TOWN OF SOUTHAMPTON: HISTORIC CEMETERY INVENTORY SHEET

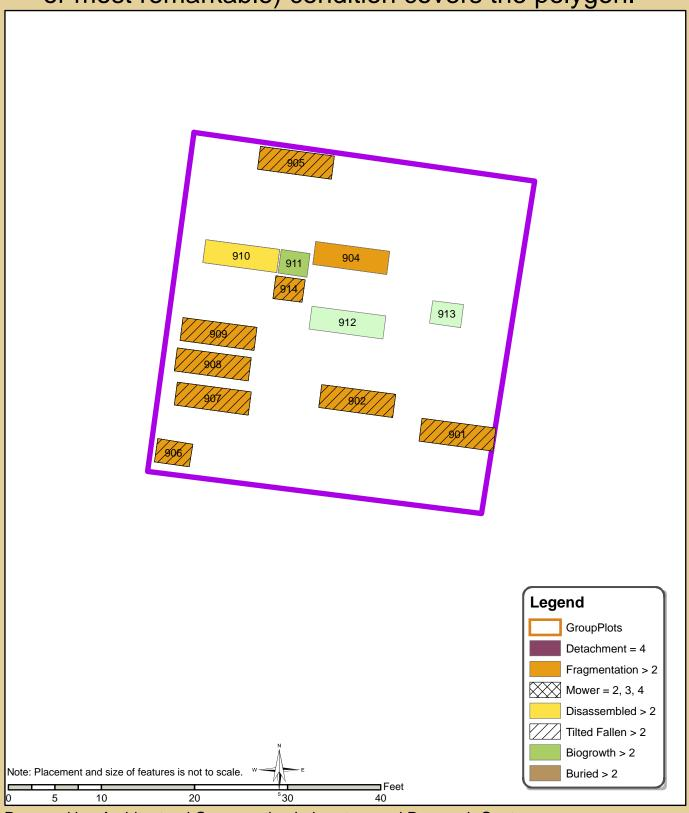
Survey File #	HistCemFL3	Photo # _		Hubbar	d 001-005
HamletF	landers To	wn List No	n/a	Acres _	317.7
Street Address _	Rte. 24/Red Cre	ek Road_Sec	tion/Block	k/Lot/	900-150-1-22
Common Name	Hubbard Cem	etery		Sta	tus? <u>inactive</u>
Historic Name _					
Owner/Contact Person: _Town of Southampton/Allyn F. Jackson, Superintendent,					
Southampton Parks & Recreation Department; Emily Oster, Town					
Historian [contact/information only: #631-653-5205] and Richard Martin,					
Director, Suffolk CountyParks, Dept./Historic Services (631) 854-0987					
Phone #	(631) 728-8585	E-	-mail		
NV	6 Newtown Lan	e, Hampton B	ays.		
Description: Prominent Features small, fenced graveyard; gravestones vandalized					
# Headstones [approx] <u>8</u> DAR # <u>n/a</u> Date Range <u>19th c</u> .					
Stone Typesmarble & granite					
Condition historic stones broken, dislocated					
Miscellaneous Features <u>replacement memorial tablet intact</u>					
Maintained by:	Town?yes	Other	r?		
Date Recorded _	February 2004	Record	ed By		Z. Studenroth_
References: Ma	ps/Views				
Published Sources New York State Cemeteries Name/Location Inventory					
1995-19	97 [p. 862]				

The 2001 digital orthophotography files are projected in the New York State Plane, NAD 83, Survey Feet projection, with a resolution of .5 feet, natural color film. Downloaded from the NYS GIS Clearinghouse.

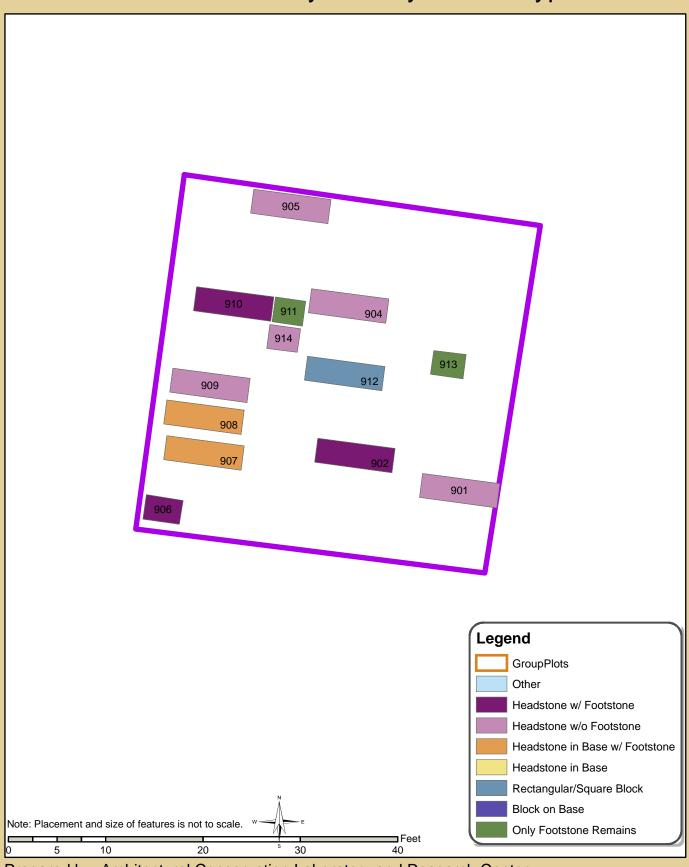


Pattern of Key Conditions

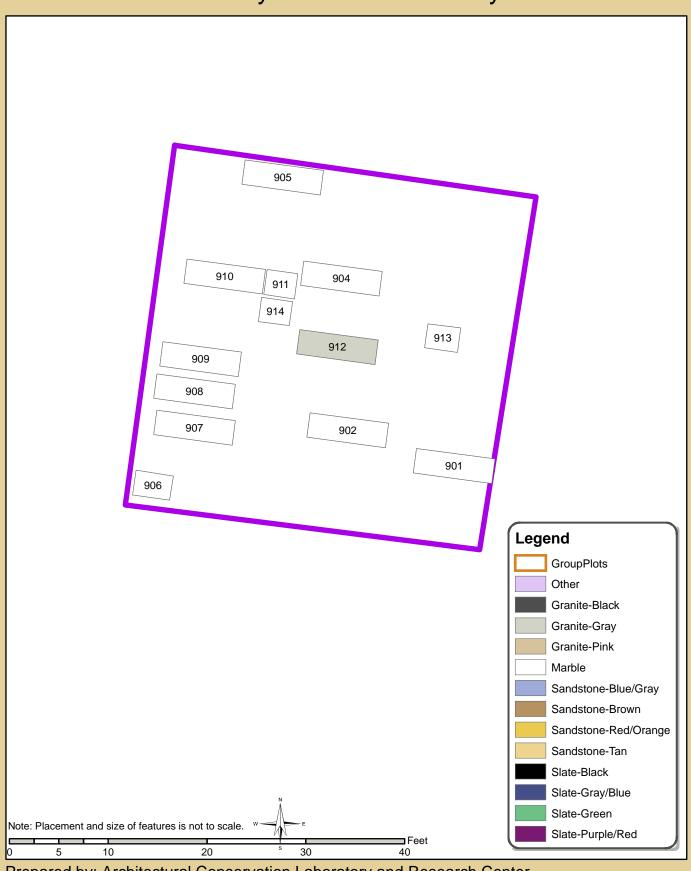
If several conditions are present, the top (most serious or most remarkable) condition covers the polygon.



Distribution by Primary Marker Type



Distribution by Material of Primary Marker



Distribution by First Death Date

