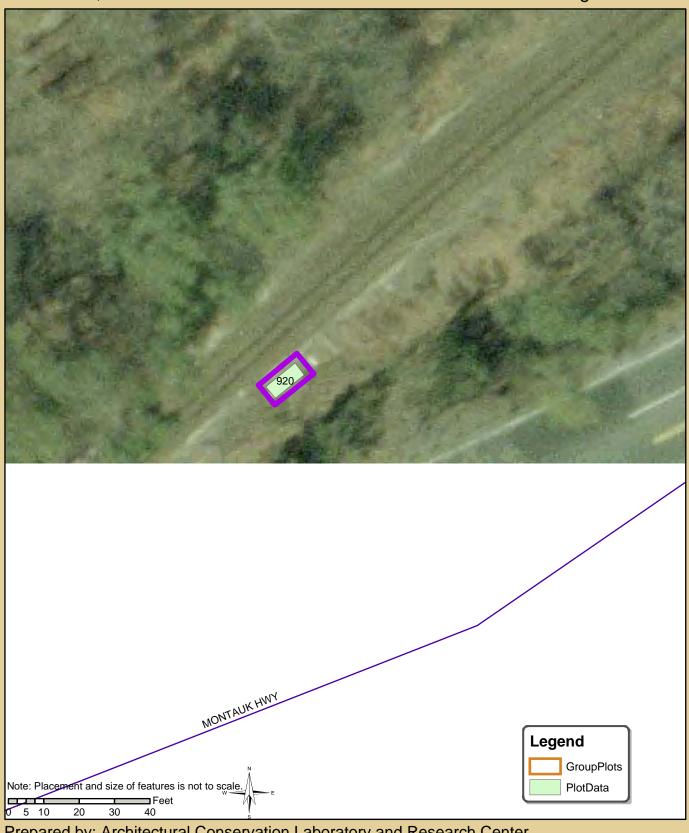
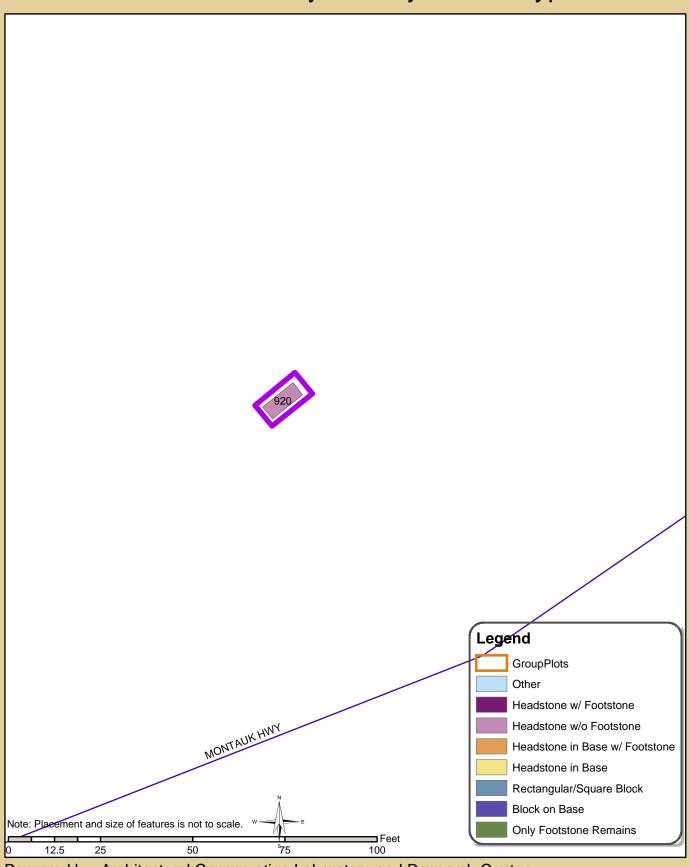
TOWN OF SOUTHAMPTON: HISTORIC CEMETERY INVENTORY SHEET

Survey File #_	HistCemHB3	IB3 Photo #		Cuffee 001-003	
Hamlet Ham	pton Bays Tov	wn List No	<u>#35655</u>	Acres	1.1 acres
Street Address 199 East Montauk Hwy. Section/Block/Lot/ 900-227-1-11					
Common Name	Rev. Paul Cu	ffee Gravesit	e	_Status?	inactive
Historic Name <u>Indian [Preacher] Grave/Indian burying ground</u>					
Owner/Contact Person: Town of Southampton/Allyn F. Jackson, Superintendent,					
Southampton Parks & Recreation Department; Emily Oster, Town					
Historian [contact/information only: #631-653-5205]					
Phone #	(631)-728-85	85		_E-mail	
Address #6 Newtown Lane, Hampton Bays, NY 11946					
Description: Prominent Features inscription [see continuation sheet]					
# Heads	tones [approx] <u>1</u>	DAR #		Date Range _	1812
Stone Typesmarble cenotaph					
Condition marker is in "fair" condition, site is neglected					
Miscellaneous Featurescast concrete & pressure-treated post & rail fence					
Maintained by: Town? <u>yes</u> Other?					
Date Recorded	February 2004	Recorded	ву <u>Z.</u>	Studenroth	
References: Maps					
Views _ Armbruster [Vol. 1/#31 (Nov/1922); Vol. 5/#667 (July/1922); Vol. 12/					
#1988-#1989, #1991-#1992 (1922); Vol. 12/#1990 (April/1927)]					
Published Sources Munsell [1882], "Town of Southampton" [p. 30]; NYS					
Cemeteries Name/Location Inventory 1995-1997 [pp. 862 & 864]					

The 2001 digital orthophotography files are projected in the New York State Plane, NAD 83, Survey Feet projection, with a resolution of .5 feet, natural color film. Downloaded from the NYS GIS Clearinghouse.

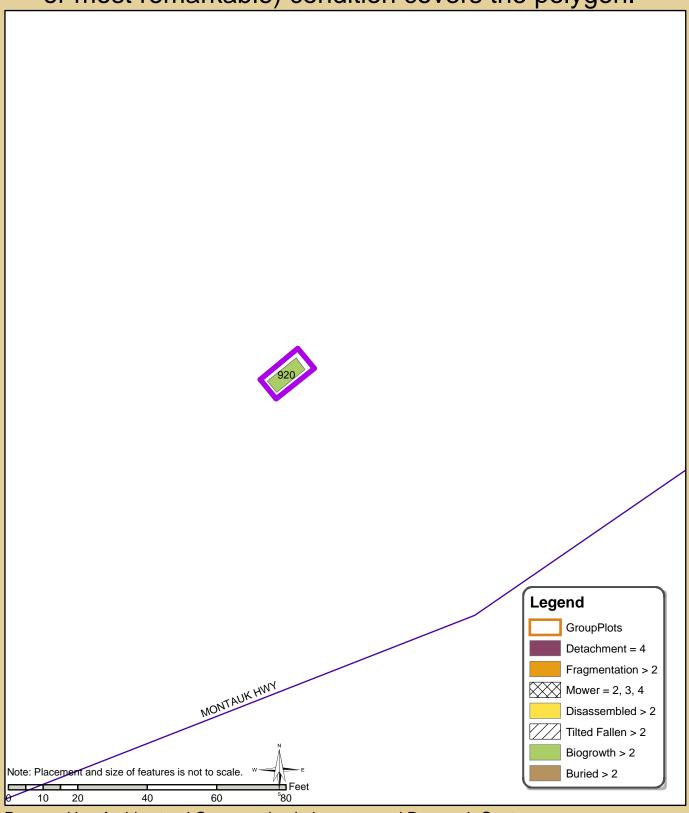


Distribution by Primary Marker Type

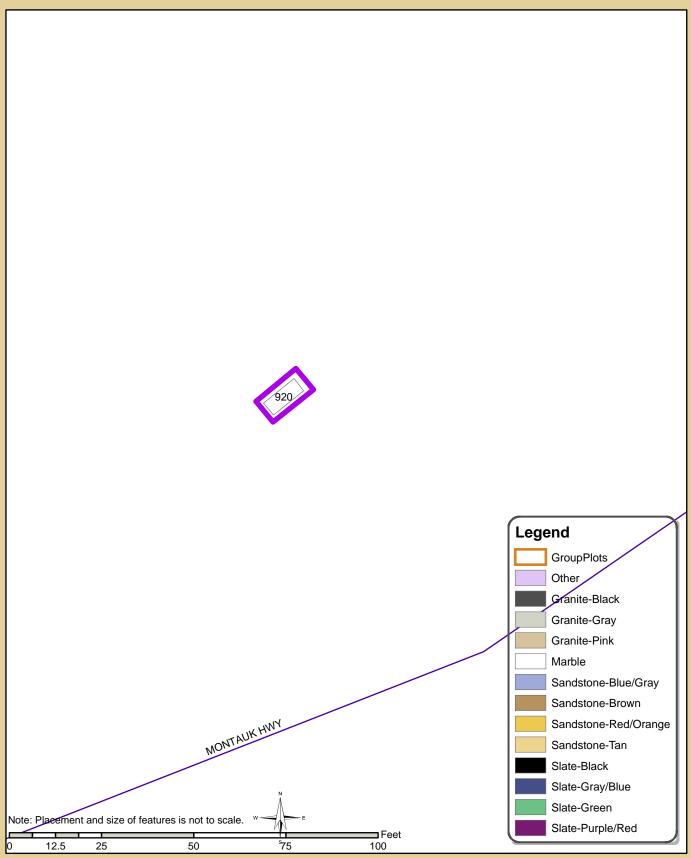


Pattern of Key Conditions

If several conditions are present, the top (most serious or most remarkable) condition covers the polygon.



Distribution by Material of Primary Marker



Distribution by First Death Date

